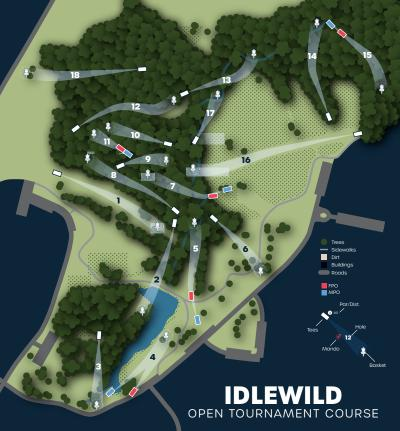




CADDIE BOOK

IDLEWILD
OPEN TOURNAMENT COURSE















IDLEWILD

Open Tournament Course . Burlington, KY



| HOLE | 1 | 2 | 3 | 4 | 5 | 6 | 7 | 8 | 9 | OUT | | |
|-------------|-----------|---------|---------|---------|---------|---------|---------|-----------|---------|----------|---------------|-----|
| PAR | 4 | 4 | 3 | 3 | 4 | 3 | 4 | 5 | 3 | 33 | 3 | |
| Dist. (ft.) | 638 | 601 | 407 | 432 | 555 | 437 | 484 | 576 | 258 | 4,388 | Ö | |
| PAR | 4 | 4 | 3 | 3 | 3 | 3 | 4 | 5 | 3 | 32 | P | |
| Dist. (ft.) | 638 | 601 | 407 | 334 | 426 | 437 | 400 | 576 | 258 | 4,077 | ŏ | |
| _ | | | | | | | | | | • | | |
| | 10 | | - 10 | 10 | | | | | 10 | 151 | | |
| HOLE | 10 | 11 | 12 | 13 | 14 | 15 | 16 | 17 | 18 | IN | TOT | |
| HOLE PAR | 10 | 11 3 | 12 4 | 13 4 | 14 4 | 15 4 | 16 5 | 17 | 18 4 | IN 34 | TOT 67 | M |
| | | | | | | | | | | | 67 | MPO |
| PAR | 3 | 3 | 4 | 4 | 4 | 4 | 5 | 3 | 4 | 34 | 9,063 | |

GENERAL NOTES

- All OB lines are marked by a painted white line.
- · 2-meter rule is NOT in effect.
- Per PDGA rules, where Drop Zones are provided, players also have the option of playing their previous lie +1 penalty throw.

HOLE-SPECIFIC NOTES

HOLE 1 — Left of marked line and beyond is OB.

Creek beyond basket is OB.

HOLE 2 — Lake around green and creek left and beyond is OB.

HOLE 3 — Road behind basket, left side/lake and beyond is OB.

Creek in front of basket is OB.

HOLE 4 — Sidewalk/road right and beyond is OB.

Lake left is OB.

HOLE 5 — Creek left and beyond is OB, excluding green.

MANDO (MPO ONLY) left of marked tree. If MANDO is missed, DZ (FPO tee) is provided +1 throw.

HOLE 6 — Road behind basket and beyond is OB.

HOLE 7 — Creek and "peninsula" right of the tee is OB.

If tee shot lands OB, DZ is provided +1 throw.

MANDO (MPO ONLY) left of marked tree off tee. If MANDO is missed, re-tee +1 throw.

HOLE 8 — Marked OB left and beyond.

HOLE 13 - Creek is OB.

Marked area left, right of the green is OB. MANDO through "Y" tree is NOT in effect.

HOLE 14 - Creek is OB.

Marked area Left of green and beyond is OB.

HOLE 16 — Tall grass left & right of fairway is OB.

Creek and marked area behind green is OB.

HOLE 17 — Creek, marked area left of creek, and marked area right and beyond is OB.

HOLE 18 – Fence behind green continuing right along marked line and beyond is OB.











HOLE MAPS LEGEND

OB Water

OB Area

Hazard Area

Rough / Marsh

Dirt Paths / Roads

Roads

Sidewalks/Cart Paths

Tree Trunks (approx.)

Open Area

Dirt Areas / Forest Floor

Cement Areas

Paved Areas / Parking Lots

General Water

Trees / Canopy

Bushes / Brush

Evergreens

to pin from tee





Distance Markers (ft.)













Tee Box (MPO/FPO)



Raised Baskets



Other Tee Boxes



Other Baskets





Measurina reference to indicate landina zone deviation from center line of play to achieve C1 or C2.



Drop Zone



Mandatory



Fences / Walls / Barriers



Buildings / Obstructions

Light Posts/Poles



4

638

FEET

194.5 m



RULES & NOTES

OB: Left of marked line; Creek long of basket and beyond (not shown).





4

601

FEET

183.2 m



RULES & NOTES

OB: Creek left and beyond; Left of white line connecting creek and pond; Pond surrounding green.





407

FEET

124.1 m



RULES & NOTES

OB: Road behind basket; Left side/lake and beyond; Creek area in front of basket.





432

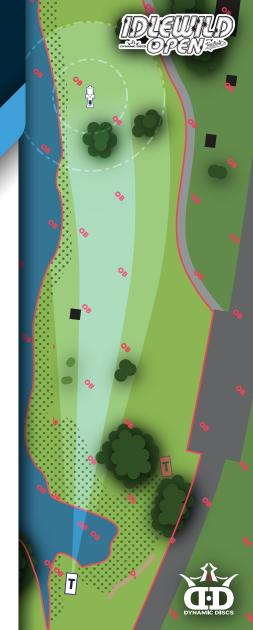
FEET

131.7 m



RULES & NOTES

OB: Sidewalk/road right and beyond; Water.





334

FEET

101.8 m



RULES & NOTES

OB: Sidewalk/road right and beyond; Water.







555

FEET

194.5 m



RULES & NOTES

OB: Creek; Left of creek and beyond until white line left/short of the green.

MANDO: Hole must be played left of marked tree. If MANDO is missed, player may proceed to DZ (FPO tee) +1 throw.





426

FEET

129.8 m



RULES & NOTES

OB: Creek; Left of creek and beyond until white line left/short of the green.





3

437

FEET

133.2 m



RULES & NOTES

OB: Road behind basket and beyond.





4

484

FEET

147.5 m



RULES & NOTES

OB: Long grass area right off the tee; Creek; "Peninsula" right/short of creek.

DROP ZONE: After any tee shot coming to rest OB, player may proceed to DZ +1 throw.

MANDO: Hole must be played left of marked tree. If MANDO is missed, re-tee +1 throw.





4

400

FEET

121.9 m



RULES & NOTES

OB: Long grass area right off the tee; Creek; "Peninsula" right/short of creek.

DROP ZONE: After any tee shot coming to rest OB, player may proceed to DZ +1 throw.





5

576

FEET

175.6 m



RULES & NOTES

OB: Marked line left and beyond.

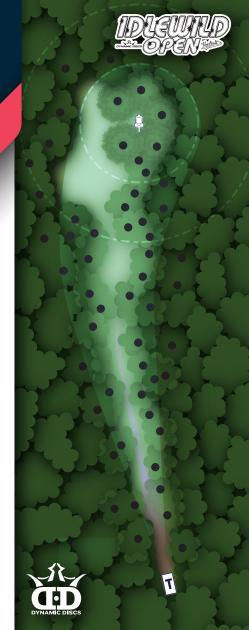




258

FEET

78.6 m

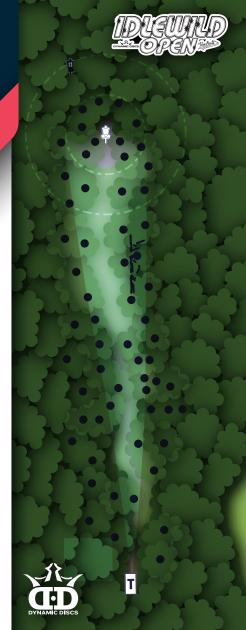




368

FEET

112.2 m





242

FEET

73.8 m





192

FEET

58.5 m





644

FEET

196.3 m





4

472

FEET

143.9 m



RULES & NOTES

OB: Creek; Marked area left of creek/green; Marked area right of green.

NOTE: MANDO through "Y" tree is NOT in effect.





4

556

FEET

169.5 m



RULES & NOTES

OB: Creek; Marked line left of green and beyond.






487

FEET

148.4 m






387

FEET

118.0 m





6

969

FEET

295.4 m



RULES & NOTES

OB: Marked tall grass left and right of fairway; creek in front of green; Beyond marked line behind basket and beyond.





287

FEET

87.5 m



RULES & NOTES

OB: Creek; Marked area left of creek; Marked area right of fairway and beyond.





4 5

650

FEET

198.1 m



RULES & NOTES

OB: Beyond fence long of basket; Marked line right and beyond.

